Kumagaya Smart City Initiatives

Feb. 2025 Kumagaya City Mayor's Office



Kumagaya City OverviewNorthern Saitama base ~

Population (households)	190,950 (90,704 households)
area	159.82 km2



(Reference) Old Nakasendo (Kumagaya-juku)

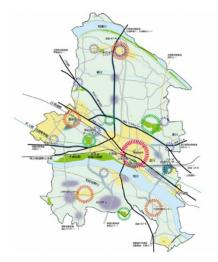


[As of January 1, 2025]

Wide-area access by Shinkansen, etc.



Urban structure and population distribution



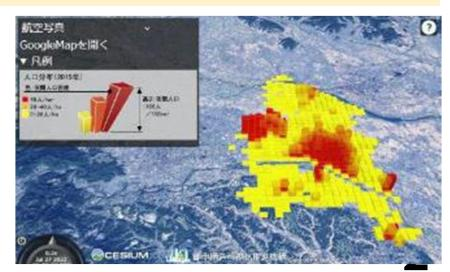




Table of Contents



- 1 Kumagaya City's vision of a smart city
- 2 First story: **Cool City** (Measures against Heat climate) Experience gained and future directions
- 3 Mindset for Making the original smart city
 - (1) Emphasis on Citizens' Security and Empathy
 - (2) Emphasis on Quick Hypotheses and Trials
- 4 Next Stories under construction: Robot



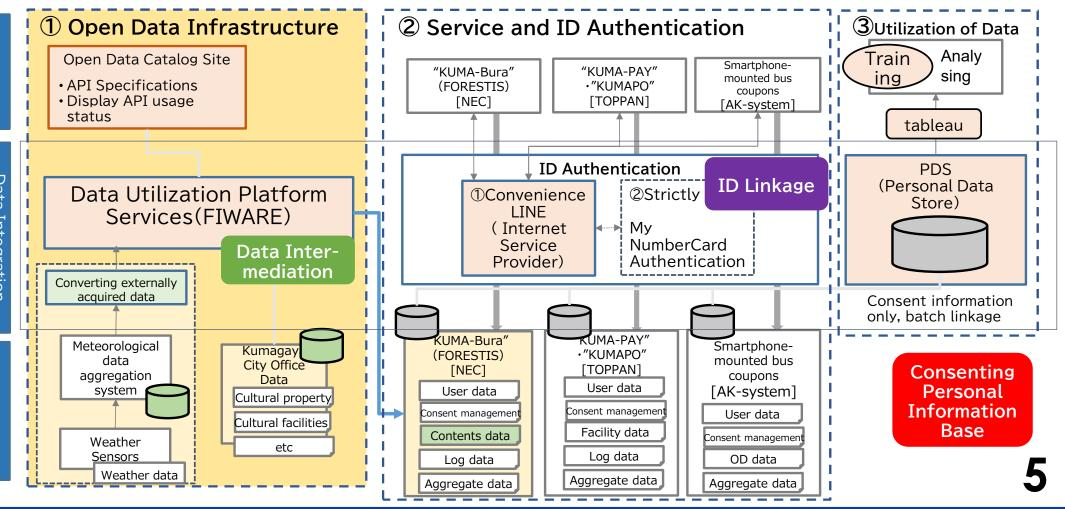
1 Kumagaya City's vision of a smart city

- 1. Key phrase is "city of tender future discovery" (July 2023)
- 2. The concept of smart city infrastructure development in the key phrases
- (1) Focus on advanced technologies that have reached the threshold of widespread use,
- (2) By presenting a utilization policy that emphasizes community and storytelling,
 - (3) We will seek to utilize it with the sympathy of the citizens,
 - (4) Ensure the sustainability of the city
- (Smart City Declaration "Bringing Society Forward with the Power of Digital and People")





(Reference) Implementation Status of Data Linking Infrastructure in Kumagaya Smart City





2 First story: Cool City (Measures against Heat climate)

- 1. Kumagaya City has the highest percentage of clear skies in Japan and also recorded the highest temperature ever recorded in Japan, 41.1 degrees Celsius, on July 23, 2018. We have conceived of various ways to live with the heat.
- 2. Re-branding the existing heat strategy as "Cool City" from a digital perspective and positioning it as the first smart city story.
- 3. Combined with community point "Kumapo," a circulating (not redeemed by cash) digital local currency system, the company is working to create a climate-compatible community that responds to heat in a unique way.

(Reference) Implementation on "Weather Observation and Data Application

① Weather sensors were installed at eight locations in the urban area around Kumagaya Station.

2 Weather simulation using a 3D city model.

Weather Simulation
Scope Chart
Simulation range
Approximately 2 km square
within a 15-minute walking
distance from Kumagaya
Station

Kumagaya Cool City Smart Package

community point Bonus grant



Cool share spots where community points can be earned, sorted by proximity.

Cool Share Spot coordinated display



You can check the location and detailed information of cool share spots.

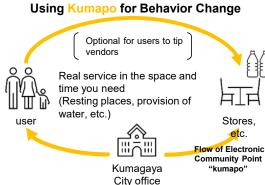
Town center heat area. visualization



Displays the results of thermal environment simulations, allowing the user to identify areas that are relatively hot.

LOD2 Maintenance Scope Map Area around Kumagaya Station (Area: 0.6k m2 Buildings: 2,100) (Maked by CityGML standard)

Smartphone Services (Kuma Bura)



Citizens, visitors and stores meke possible Win-Win Urban center Welcome

-



Experience gained and future direction

- 1. It is effective to obtain a series of experiences of "sensors, systems, implementation of services, and analysis of service use data" in order to develop human resources who will think about "sufficient systems to improve the wellbeing of citizens".
- 2. We can make a realistic argument for attracting environmental research and industry only if it considers the balance between "smart enough" and "sustainable".
- 3. We will promote collaboration with local universities' data science departments. Also, forming a new non-profit organization to expand collaboration with other research institutions, etc.



Mindset for Making the original smart city (1)Emphasis on Citizens' Security and Empathy

- 1. Kumagaya SC, together with the community, will emphasize citizen security and empathy.
- 2. disseminate the following information from the planning stage.
- (1) Emphasis on "common data" created together with citizens. (kumagaya city's own name for extension of "open data," . For example, barrier-free information on facilities is created and released with the cooperation of the private sector.)
- (2) Provide platforms for the public and private sectors to utilize those data together. (For example, 3DGIS and "Kumapo Place" a matching website for circulating digital local currencies.)
- (3) Provide "Web Common Space". (For example, Kumagaya City office probide a Living-Labo" Community Laboratory" by Slack and on an attempt to use Dicidim for area management.)



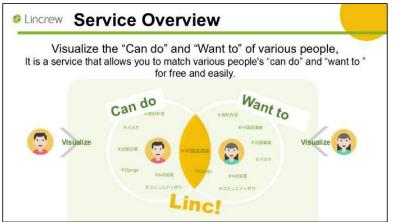
(Reference) Overview of "Kumapo"&" Kumapo Place"



"Kumapo" are points distributed to participants of "Energize the Town" activities such as community activities. "Kumapo" have no cash value.

The accumulated "Kumapo" can be exchanged for services and souvenirs provided by the city and cooperating organizations. It is also possible to send and receive between users.

The circulation of "Kumapo" creates human connections and stimulates mutual aid and community activities.



"Kumapo Place" uses the web service "Lincrew". As with "Kumapo", use of the service is limited to registered users of "Kumabura" which is Kumagaya City's urban service portal web application, to ensure a certain level of security for users.

By allowing Kumapo users to post what they "can do" and what they "want," the project aims to revitalize the local community by building a new community among users connected to the Kumapo community and expanding the existing community.



(Reference) Kumapo's circulation and community involvement

[Birth]

Event participants receive from organizations engaged in activities of a public

Personal Login Bonus

fields.

Expand participation of organizations and individuals in Kumagaya City's data-enabled community maintenance.

Digital Advantage 1

Acceleration of circulation through evaluation mechanisms, gaming, etc.

Circulation generated by the "handing over" function of noncash (non-shopping) local currency

Improvement of satisfaction for each members through exchange of contributions.

A World Supported by Volunteerism

(This perimeter circle means the activating the surrounding field of activities rather than encroaching on the Volunteer Values)

(Need to illustrate a model course of smooth circulation at the beginning of implementation)

[Recirculation]

Each organization will devise its own method of collecting points, such as exchanging them for experiences or accepting donations for specific activities, to re-circulate the points.

The city collects points in exchange for experiences provided by the city, entry into prize competitions, etc., and recirculates them.

Reinforcement of the motive for point collection.

Extinguished by prescription.

Reinforcing the motivation for utilization.

Digital Advantage 2

Facilitation of circulation through web matching

11



Mindset for Making the original smart city (2)Emphasis on Quick Hypotheses and Trials

- 1. Kumagaya SC emphasizes quick hypotheses and trials.
- 2. The smart city practices are not only as "an opportunity to develop digital human resources" but also as "an opportunity to gain experience in public-private partnership city planning in a fast-track manner".
- 3. We are presenting the concept of the OODA (OODA) loop in urban development. Through the practice of "temporary" and "provisional use," which incorporates private sector proposals and operates on a yearly basis, the private sector and the organization at the same time realize that "real change is possible".

(Reference) Concept of "planning" and "execution" loops that makes possible to respond quickly to change

While the PDCA Cycle is based on the premise that a single cycle is based on a plan, the <u>OODA Loop</u>, shown in the figure below, allows for a high degree of flexibility, such as the ability to return to the previous step and resume the loop as needed, and is <u>more responsive to change</u>. On the other hand, to take advantage of this characteristic, it is necessary to <u>be constantly observant and analytical in</u> order to capture changes.

In editing the "Hoshikawa Future Vision," we decided that the OODA Loop approach was appropriate for promoting communication using digital methods in addition to face-to-face communication, and for practicing city planning that responds to changes in society by utilizing data in city planning.







4 Next Stories under construction: Robot

- 1. While building the image of citizens through dialogue, we plan to start working on the robot industry as a second theme.
- 2. We use the following methods for dialogue with the public.
 - (1) "Community Lab"(the name of the Living Lab in Kumagaya City)Slack is used as a web-based communication tool.
 - (2) "Scene Sketch"


Utilizing image generation AI, Elementary and junior high school students as well as adults propose "Future Kumagaya City".



(Draft)Direction of development for industries in the new era

~To develop an appropriate structure and scenario for Kumagaya, we will work on the study with reference to population and industry data. ∼

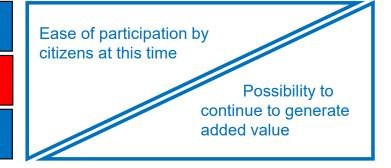
The new industries for a new era



(1) Weather Observation, Data Application, Cool Ideas

(2) Lifestyle Support Robot and Drone Demonstration

(3) (Tentative) Leading Agriculture (including Smart)



As a set of three fields, We will maintain our competitiveness by switching the leading fields according to the current technological, social, and stakeholder conditions.

We plan to position this as "Kumagaya's industrial model for the new era".

And we will work on networking with related parties from a long-term perspective.



(Reference) Outline of the Seen Sketch Contest and Related Initiatives

The "Scene Sketch Method" is a method of expressing the Future Kumagaya City by drawing pictures and adding stories to them, even if it is difficult to express in words only.

The event is held as a method to incorporate the ideas as new ideas to serve as a reference for future policy deliberations by the city office, and to lead to the creation of a new era of industry through public-private partnership.



From the FY2023 entries, ideas such as "Measures against heat, cooling the city" were used as references, and have actually been incorporated as themes for the FY2024 Smart Cool City Workshop.

The same study will be conducted for works in FY2024. Furthermore, with the aim of uncovering more outstanding proposals for FY2025, opportunities will be provided for everyone from students in the PC clubs of junior high schools in the city to university students to exchange opinions, and efforts will be made to disseminate the methods of using image generation AI.



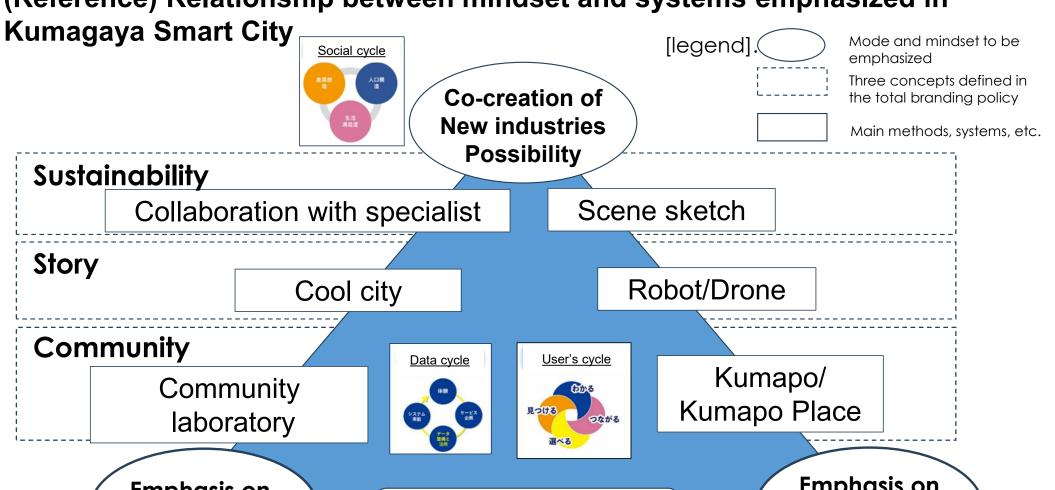
Discussions with the PC club of a junior high school in the city (February 2025)



Examples of winning entries in the Real Division (February 2025)



(Reference) Relationship between mindset and systems emphasized in



Emphasis on **Quick Hypothesis** and Trial

Urban center manegement through utilization of existing assets and provisional use

Emphasis on Citizens' Security and Empathy

