Spatial Planning in Serbia


Comments from Participants

Siniša Trkulja

Spatial Planning Platform (SPP)


Fukuoka, 31st of August 2018

Toward a Concrete Utopia: Architecture in Yugoslavia, 1948-1980 is the exhibition in Museum of Modern Art (MoMA) New York from 15th of July 2018 to 13th of January 2019, it includes more than 400 visual documents from Yugoslavia during the 45 years after WWII until its break-up.



Urban Planning Institute of Belgrade, Belgrade Master Plan, 1949-50, Belgrade, Serbia.

NATIONAL TERRITORIAL POLICY DOCUMENT





NATIONAL URBAN POLICY DOCUMENT

In January 2018 the Government of Serbia adopted Conclusion to start the elaboration of National Strategy for Sustainable and Integrated Urban Development until 2030.

Kick-off Conference on the 2^{nd} of February 2018 with slide presented during the conference.

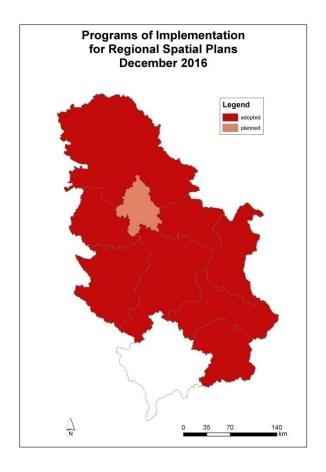


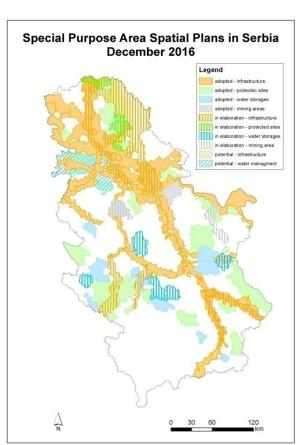


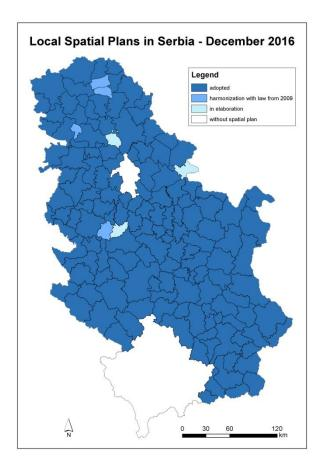
Thematic round tables (housing, inclusion, economic development, urban structures, environment, infrastrucutre, culture) held in March.

Three workshops in June and July: national objectives of urban development (photo), financing, implementation and monitoring of the strategy.

TERRITORIAL COVERAGE OF SERBIA BY REGIONAL, SPECIAL PURPOSE AND LOCAL SPATIAL PLANS

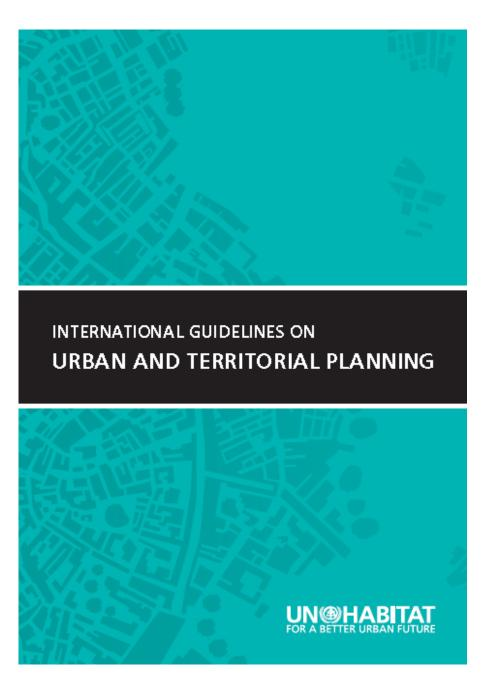






Three types of urban plans:

- General urban plan (master plan for 27 settlements with the status of city)
- General urban regulation plan (zoning plan for an entire settlement)
- Detailed urban regulation plan (zoning plan for a part of settlement)



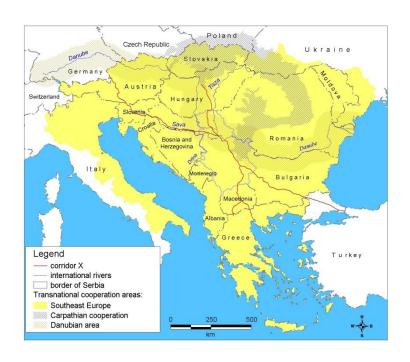
- Decree on the Program of
 Implementation of the Spatial Plan of
 the Republic of Serbia for the period
 2016 to 2020, adopted by Government
 of Serbia in December 2016
- The New Urban Agenda with its p.93
 was translated into Serbian language in 2017, after its adoption at the Habitat III
- Conclusion on the elaboration of the Strategy for Sustainable Urban Development in the Republic of Serbia until 2030, adopted by Government of Serbia in January 2018
- Standing Conference of Towns and Municipalities as national association of local governments is occasionally organizing capacity building related to NUA, IGUTP and SDGs
- International guidelines on Urban and Territorial Planning to be translated into Serbian language in 2018

INTERNATIONAL AND MACROREGIONAL DIMENSION



WESTERN BALKAN NETWORK

ON TERRITORIAL GOVERNANCE



Being a country of relatively small size, the spatial integration of Serbia with neighboring countries in the Balkan region is very important. Spatial integration is a part of national territorial policy dealing with cross-border, transnational and interrigional territorial cooperation.