

History of Traffic Safety Measures: Relevant Legislation, Organization and Policy

November 27, 2012



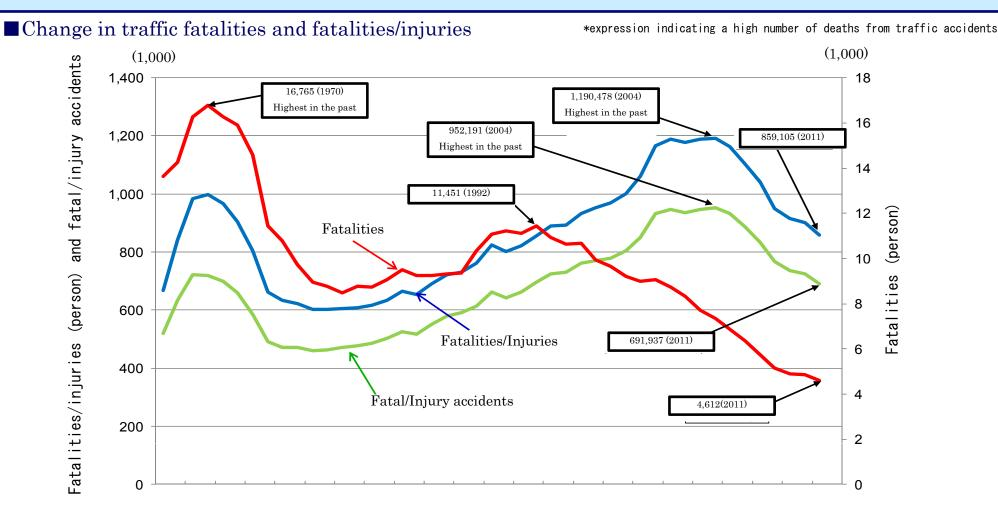


Current Traffic Accident Conditions in Japan



Traffic Accidents in Japan (1) ~Change in Traffic Injuries and Fatalities Ministry of Land

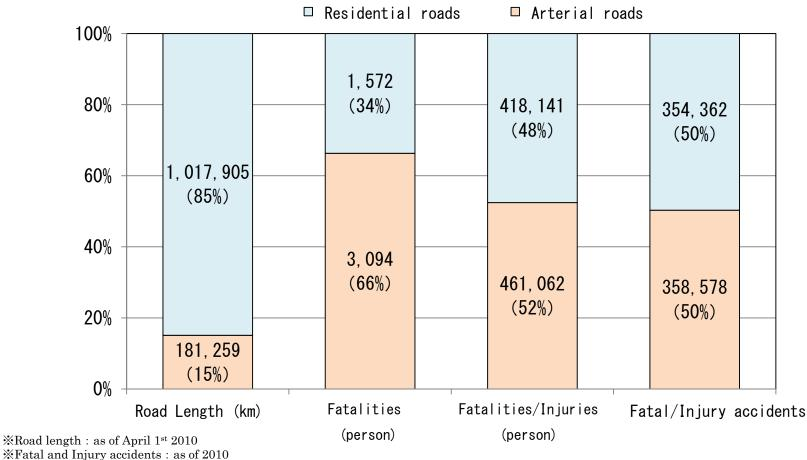
- ◆The "Traffic War,*" led by post-war motorization, became a social problem with fatalities reaching a record high of 16,765.
- ◆Since 1993 fatalities have decreased, while both fatal/injury accidents and fatalities/injuries increasing until 2004 and then taking a downward turn from 2005.



4/3 of traffic fatalities take place on arterial roads

◆Half of the fatal and injury accidents occurred on residential roads

Traffic accidents by road type

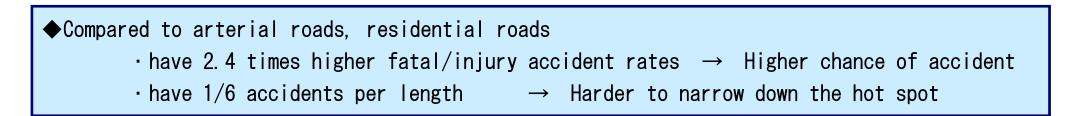


*Fatalities and Fatal/Injuries : as of 2010

*Arterial roads : National Highways, Principal Regional Roads, Prefectural Roads

%Residential Roads : Municipal Roads, and other (roads other than "public roads" determined in the Road Law such as farm roads and private roads)

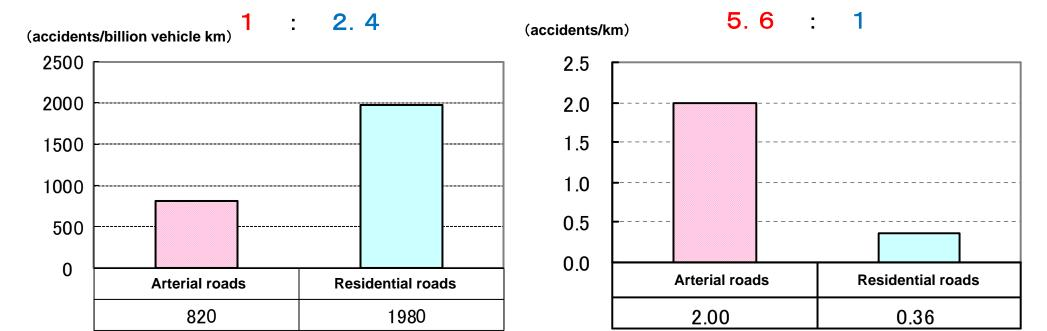
Traffic Accidents in Japan (2) ~Arterial and residential roads 2 2 Ministry of Land, Infrastructure, Transport and Tox



Traffic accidents by road type (2009)

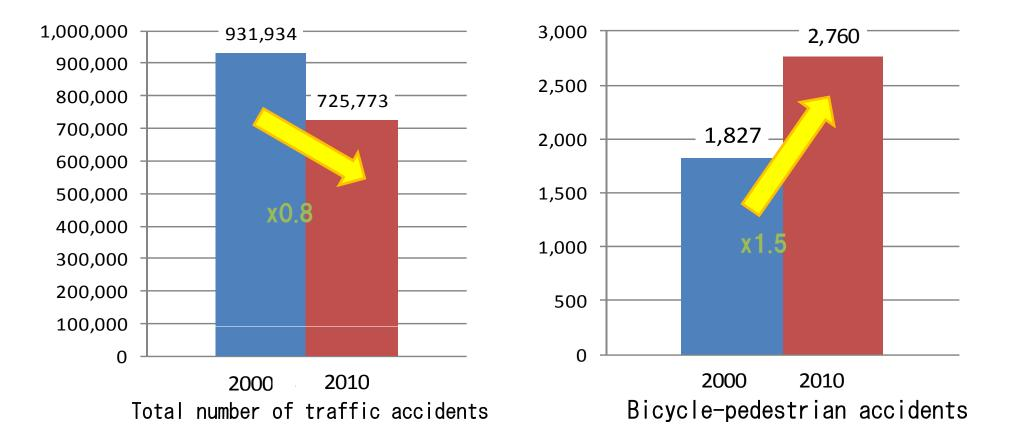






Data from the Police, Annual Report of Road Statistics and Annual Transport Statistics A

Total number of traffic accidents decreased by 20% during the last decade, while bicyclepedestrian accidents increased by 150%.

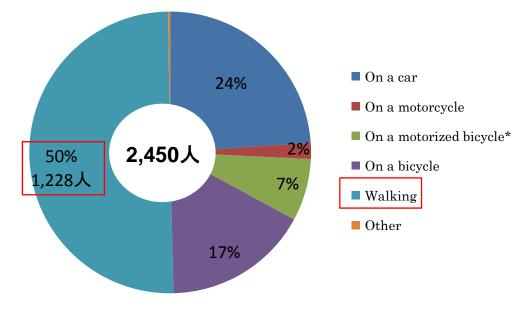


◆50% of elderly traffic accident deaths occur while the person is walking

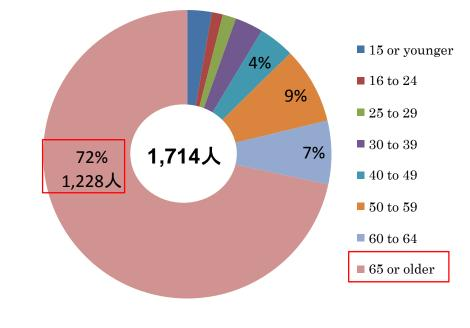
◆72% of traffic accident deaths that occur while walking are the elderly

 \Rightarrow Fatalities of elderly while walking accounts for 25% of total fatalities.

Elderly traffic accident deaths by situation (2010)



■Traffic accident deaths while walking by age



Data from the Police

Data from the Police



Road Traffic Safety Policy System



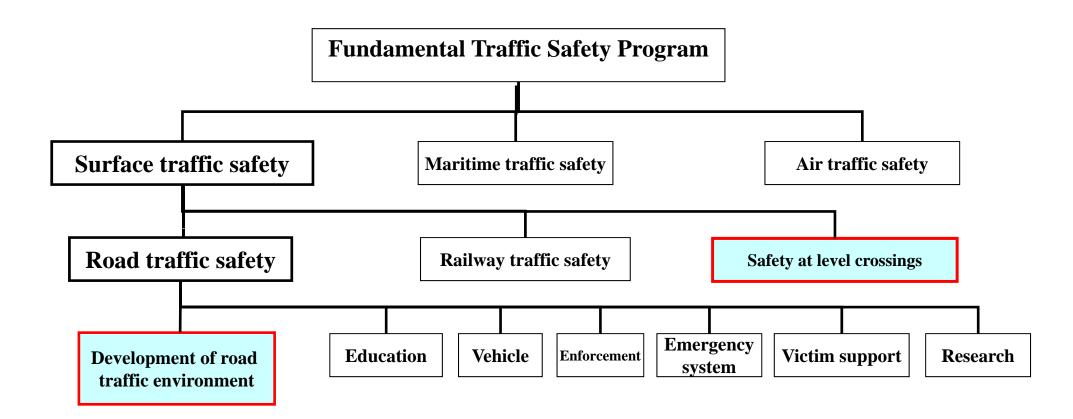


Traffic Safety Policies Basic Act (June 1, 1970 Act No. 110)

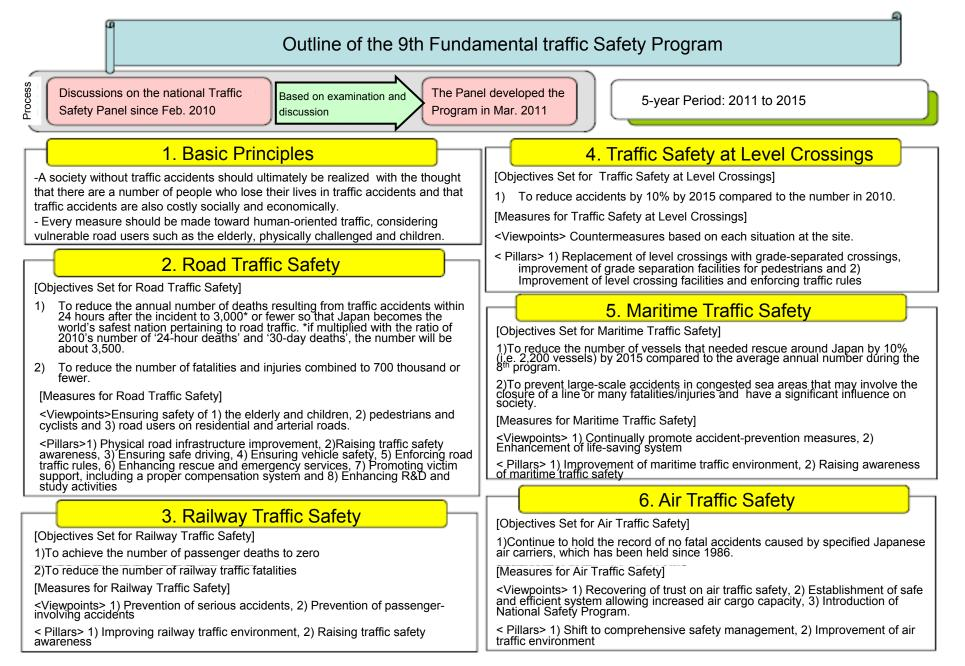
National	
National	Fundamental Traffic Safety Program (the 8 th program formulated on Mar. 14, 2006)
Government	 National Traffic Safety Panel develops and recommends to PM (Article 22) Annual report to the Diet on the summary of the program and measures undertaken (Article 13) →White paper on Traffic Safety in Japan
Prefectural	
Government	Prefectural Traffic Safety Program (Article 25)
	 Prefectural Traffic Safety Panel develops (Article 16) Formulates prefectural traffic safety program annually (Article 25)
Municipal	
Government	Municipal Traffic Safety Program (Article 26)
	 Municipal Traffic Safety Panel develops (Article 26) Formulates municipal traffic safety program as necessary (Article 26)

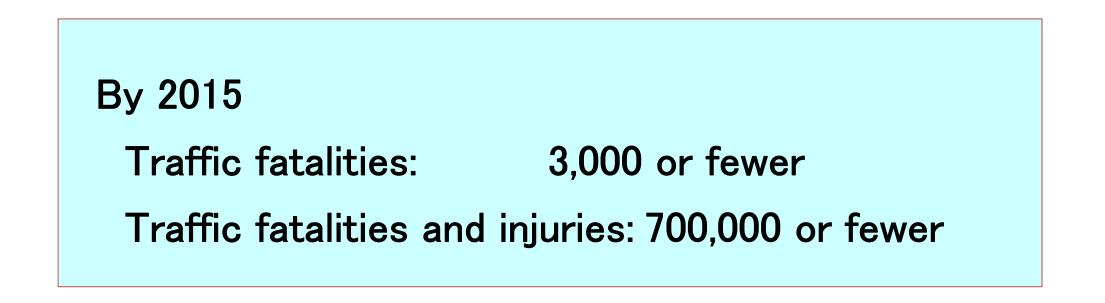


- Fundamental Traffic Safety Program is developed every 5 years since 1971 as a comprehensive and long-term all-mode traffic security outline plan based on the Act on Traffic Safety Policy (enacted in 1970).
- The current program is the 9th program covering from 2011 to 2015.









If multiplied with the ratio of 2010's number of '24-hour deaths' and '30-day deaths,' the number will be about 3,500.

- In addition to the conventional safety measures as a basis, quick response to change in socioeconomic and traffic circumstances, <u>enhanced data-collection and analysis of</u> <u>real traffic accidents</u> and possibly effective new measures will be used for more efficient implementation.
- In order to improve measures, it will be necessary to <u>target the setting by measure to</u> <u>the fullest extent possible</u> and <u>effect evaluation after the implementation of the</u> <u>measure</u>.
- Considering the future socioeconomic and traffic circumstances, <u>the following</u> viewpoints should be given serious consideration;
- 1) To ensure elderly and child safety
- 2) To ensure pedestrian and cyclist safety
- 3) To ensure the safety of road users on residential and arterial roads

Organization Structure for Traffic Safety



Article 14 (Development of Fundamental Traffic Safety Program)	Member: Relevant 12 ministers (Director-general Cabinet Secretary, minister for a particular field (traffic safety, Okinawa and Northern Territories Affairs), ,Chair of the National Pubic Safety Commission, minister for a particular field (finance), Minister of Minister of Internal Affairs and Communications, Minister of Justice, Minister of Education, Culture, Sports, Science and Technology, Minister of Health, Labor and Welfare, Minister of Agriculture, Forestry and Fisheries, Minister of Economy, Trade and industry, Minister of Land, Infrastructure and Transport and Minister of Defense)
Traffic Task Force	
cision of National Traffic Safety Panel	Enacted on Dec. 26, 2000 Partly amended on Dec. 8, 2005 Partly amended on Jun. 13, 2006
iaison and promotion of actual measure	Chair: Minister for a particular field (traffic safety) es) Member: Relevant 15 administrative vice-ministers
	(Vice-minister of the cabinet office, Director General of NPA, Financial Services Agency Commissioner, Vice-minister of the public management, home affairs, posts and telecommunications, Director general of fire and disaster management agency, Vice-minister of Justice, Vice-minister of education, culture, sports, science and technology, Vice-minister of health, labor and welfare, Vice-minister of Agriculture, Forestry and Fisheries, Director-general of Fisheries Agency, Vice-minister of Economy, Trade and Industry, Vice-minister of Land, Infrastructure and Transport, Director-general of Metrological Agency, Director-general of Japan Coast Guard and Vice-minister of Defense)
Prefectural Tra Decision of traffic safety task for (Prefectural-wide initiative of the	Article 16 of Act on Traffic Safety Policy
	Municipal Traffic Safety Panel (on a voluntary ba Article 18 of Act on Traffic Safety Policy (development of municipal traffic safety program

Reference: MLIT based on the documents released by Cabinet Office



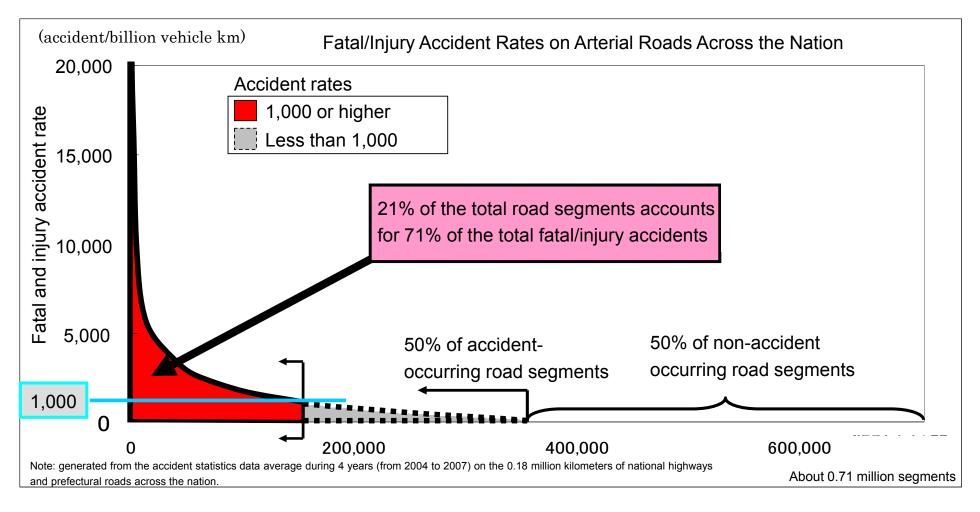
Traffic Safety on Arterial Roads



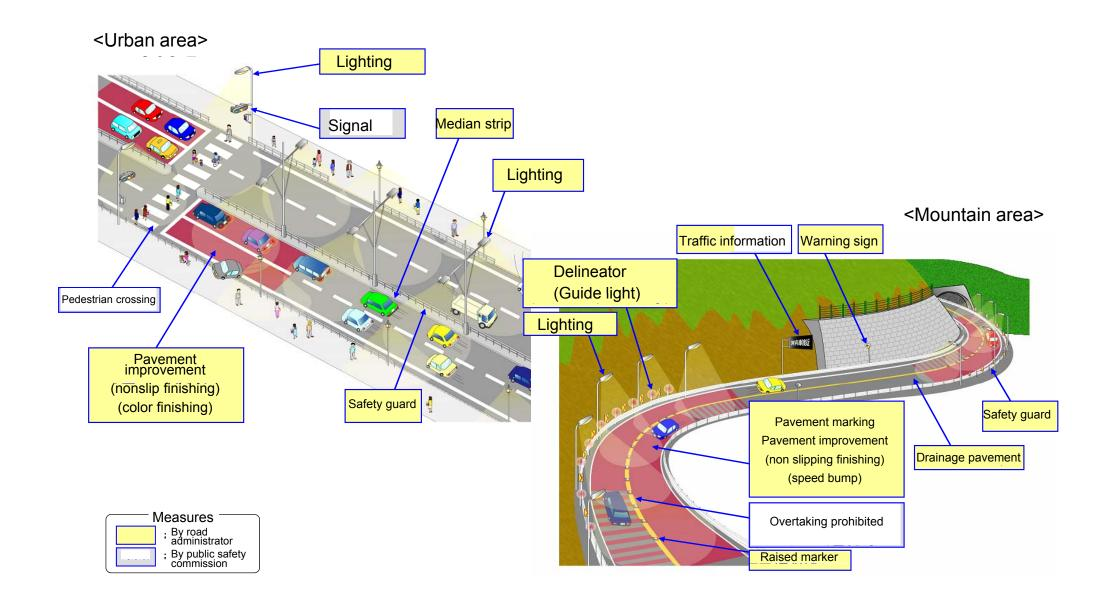
Traffic Safety on Arterial Roads



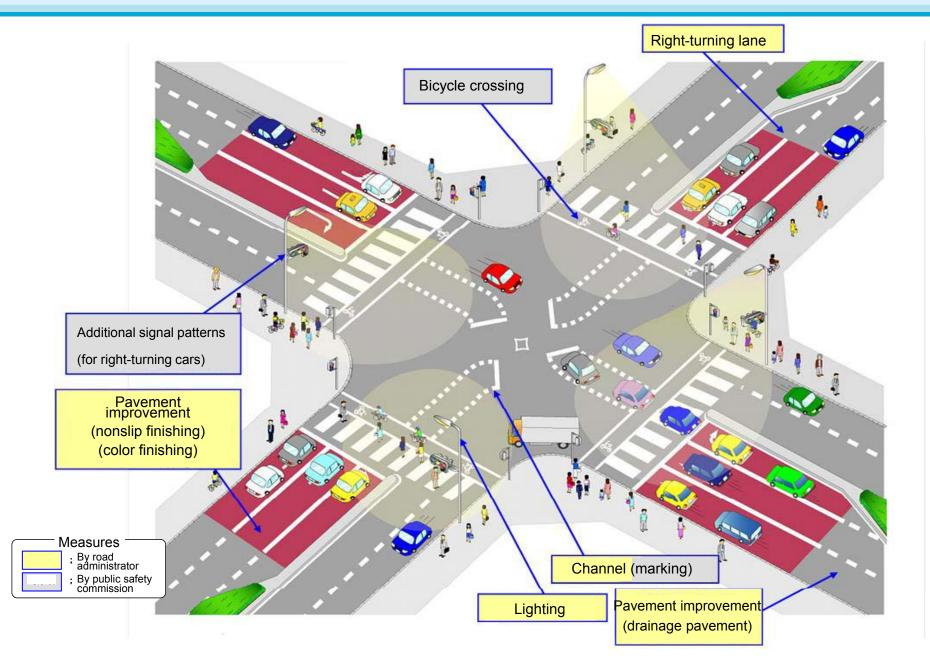
\$21% of the total road segments accounts for 71% of the total fatal/injury accidents, when all 0.71 million segments of 0.18 million kilometers of arterial roads across the nation are arranged in order of fatal/injury accident rate.



Illustrative Description of Improvements at Black Spot (Basic Segment) tinistry of Land, Infrastructure, Transport and Tourism



Illustrative Description of Improvements at Black Spot (intersection) Ministry of Land, Infrastructure, Transport and Tourism

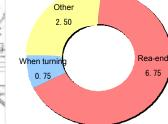


Example of Measures Taken at a Black Spot (Mishima Bridge on National Hwy 31) istry of Land, Infrastructure, Transport and Tourism

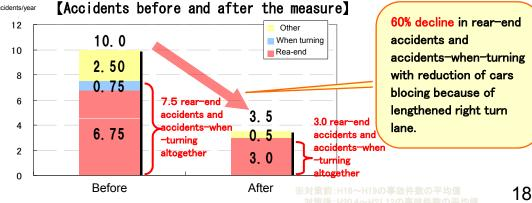
60% decline in rear-end accidents and accidents-when-turning with smoother traffic

Countermeasure (Extended right-turn lane and colored pavement) ●40 fatal and injury accidents occurred from 2004 to 2007 **Before** Afte (i.e. 4.000 accidents/billion vehicle km). Waiting right-turning cars block the cars going straight. causing rear-end accidents. As a countermeasure, the length of the right turn lane was extended and the pavement surface was colored, which **Right turn lane was** Waiting right-turning cars extended to reduce reduced cars turning right from blocking cars going straight. backed-up and block the Legend right-turning cars that main lane Right_tune lane Legend block main lane traffic Colored lane Right tune lane [Location] [Fatal and injury accident rates] Extension of right-turning Right-turning cars blocking To Kitakyusyu To Kitakyusyu lane and coloring pavement main lane traffic Fatal/Injury Accident Rates on Arterial Roads Across the Nation 20.000 sent rates 1,000 or higher Less than 1,000 E 15 000 hiba Bridge Intersectio Mishima Bridge To downtown National Hwy 3 To downtown Fukuoka **Fukuoka** Cause of accident Effect (60% decline in rear-end accidents and accidents-when-turning) [Accidents before and after the measure] Accidents/year Legend Right tune lane 60% decline in rear-end 12 Other Other 10.0 accidents and When turning 2.50 10 Rea-end accidents-when-turning

Short right turn lane, only 30m, does not accommodate enough cars. Overflowed right-turning cars block the traffic of cars going straight.



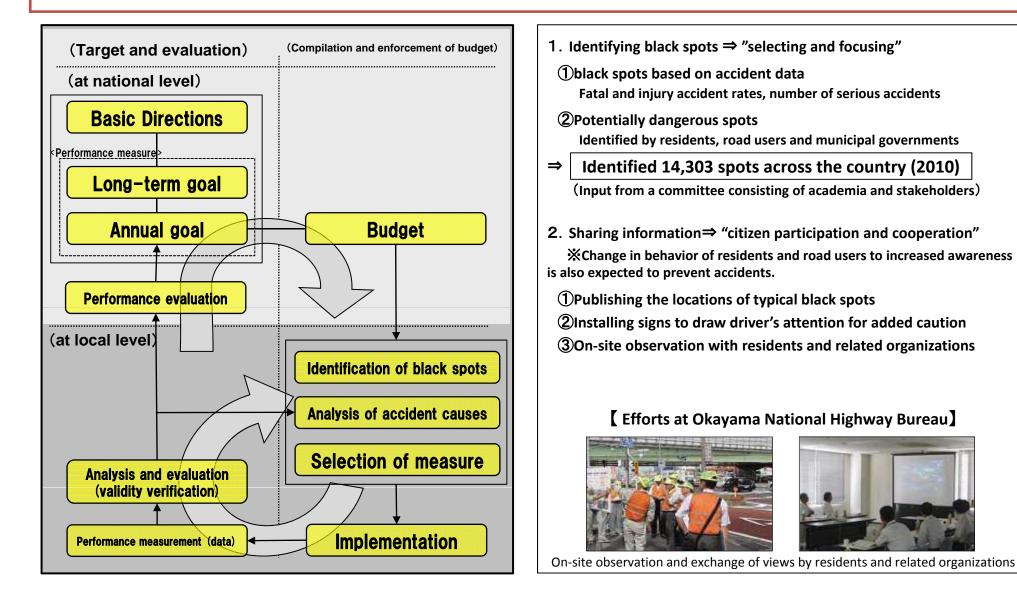
[Accidents at Mishima Bridge intersection by cause]





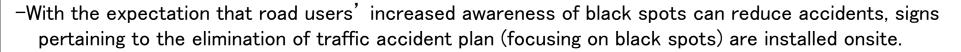
"The plan for the elimination of traffic accidents (focusing on black spots)" is being implemented by intensively and effectively tackling

traffic accidents through the approach of "selecting and focusing" and "citizen participation and cooperation."



19

Installing Signs for Caution and Onsite-observation



-Black spots, spots with serious accidents in recent years, school roads and particular spots that citizens are concerned with are inspected onsite by local interested parties and relevant organizations, such as the prefectural police.



Note: the signs say "Danger, this is a black spot. Not traffic accident plan is ongoing"

[Example Caution Signs]

Shizuoka Shinbun, Jan 19, 2011

(Onsite inspection**)**

Note: the newspaper article says on-site inspection was carried out on the black spot of National Hwy 246.

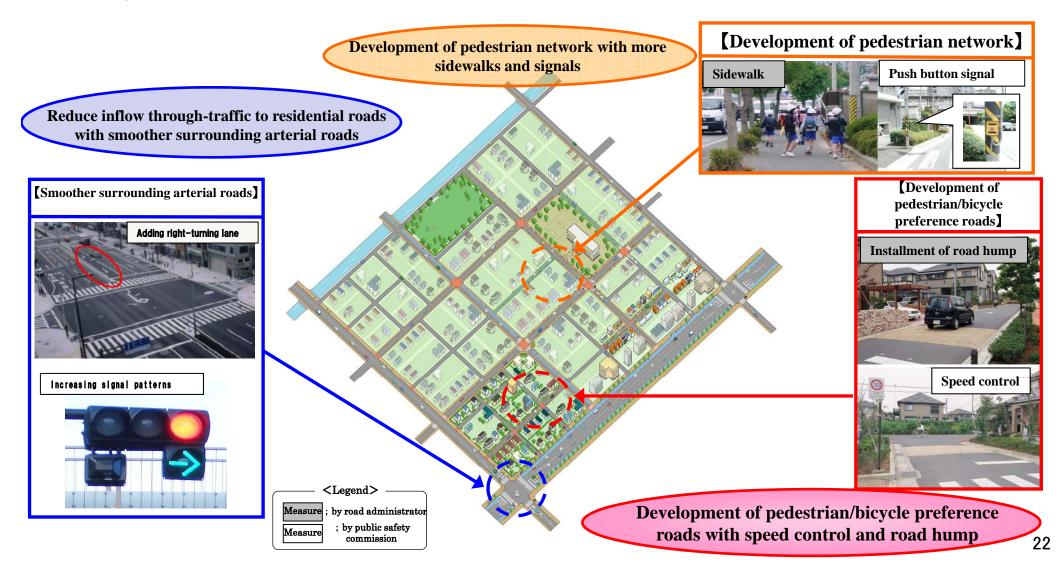


Accident Prevention in Residential Areas



Development of Safe Pedestrian Areas

-Road administrators work in cooperation with a public safety commission in an area-wide comprehensive accident prevention measure. For example, MLIT and the police designated hot spot areas as "Safe Pedestrian Areas" (<u>796 areas</u> in Jul. 2003 and <u>582 areas</u> in Mar. 2009) where through-traffic tends to flow into the residential roads.

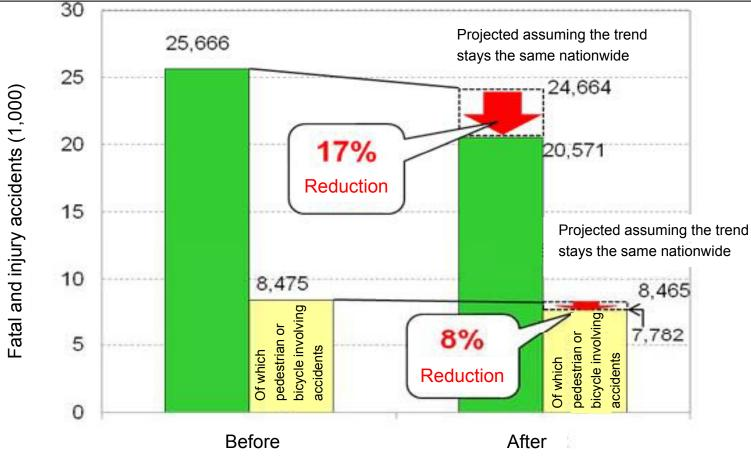


Effects of "Safe Pedestrian Area"



Effects of Safe Pedestrian Area

 Traffic accidents were reduced by 17% in the areas where "Safe Pedestrian Area" measures were completed by 2009, among the designated areas in 2003 (8% reduction in accidents involving pedestrians and cyclists).

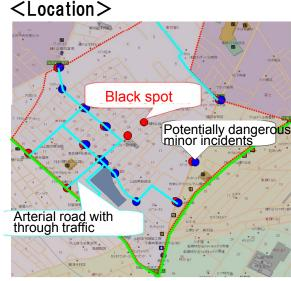


Reduction in fatal and injury accidents and reduction effect

Example of Development of a Safe Pedestrian Area (Kamagaya City in Chiba Pref)



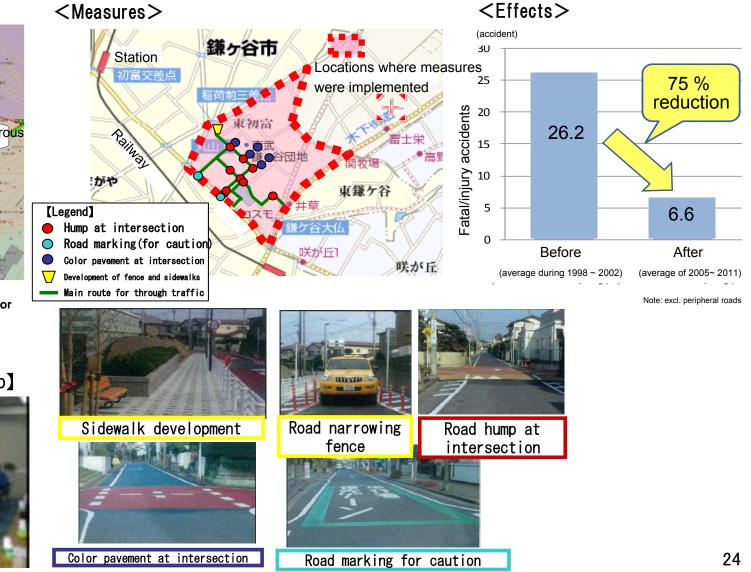
- Involving residents through a workshop where specific measures will be decided using reports on potentially dangerous minor incidents.
- ◆Sidewalks, road narrowing fence, road hump at intersections are developed, which reduced traffic accidents by 75%.



 \cdot Give priority in development to a black spot that is also prone to potentially dangerous minor incidents.

<Discussion on measures>







Traffic Accident Prevention on School Roads



Traffic Safety on School Roads



-Traffic accidents involving elementary school students on their way to and from school have increased over time.

-A meeting for ensuring traffic safety on school roads was held involving vice ministers of MLIT, MEXT and NPA on May 28th.

[Decisions]

* MLIT: Ministry of Land, Infrastructure, Transport and Tourism MEXT: Ministry of Education, Culture, Sports, Science and Technology

NPA: National Police Agency

(1) Enhance cooperation at national level

Liaison conference between MEXT, MLIT and NPA will be held

(Input from experts and follow-up of urgent joint inspections)

(2) Develop cooperation between related organizations at regional level

ODevelop cooperation between parents and residents in addition to school boards, road administrators and the police to ensure traffic safety on school roads.

(3) Carry out cooperative urgent inspections

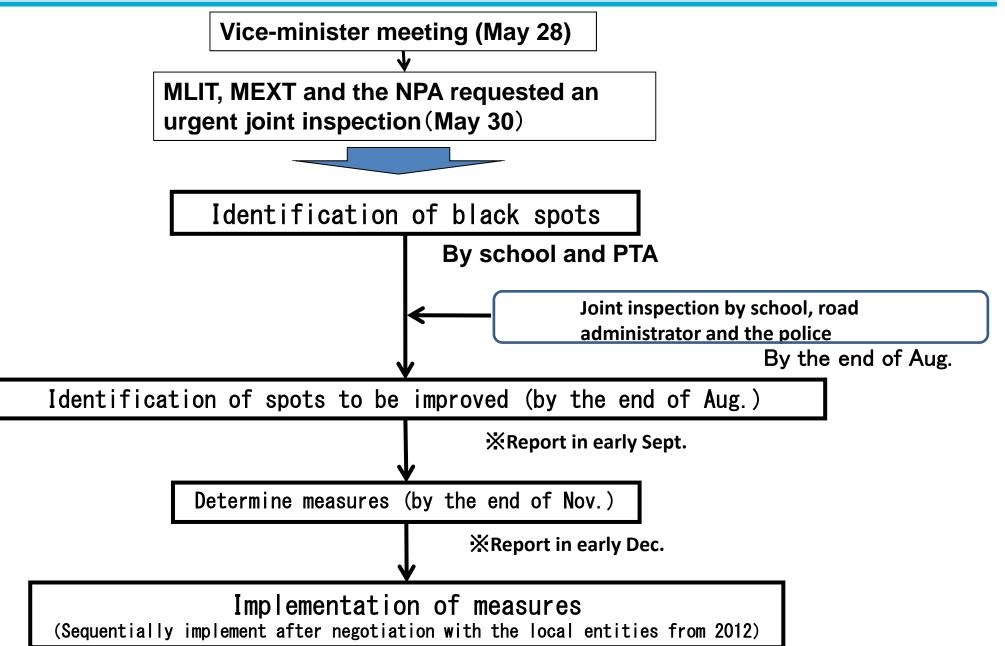
OCarry out cooperative urgent inspections of school roads with the team mentioned above by the end of August.

ORelevant players will cooperate to consider countermeasures based on the results of the inspection.

MLIT, MEXT and NPA requested urgent joint inspections to road administrators, school boards/schools and prefectural police (May 30^{th})

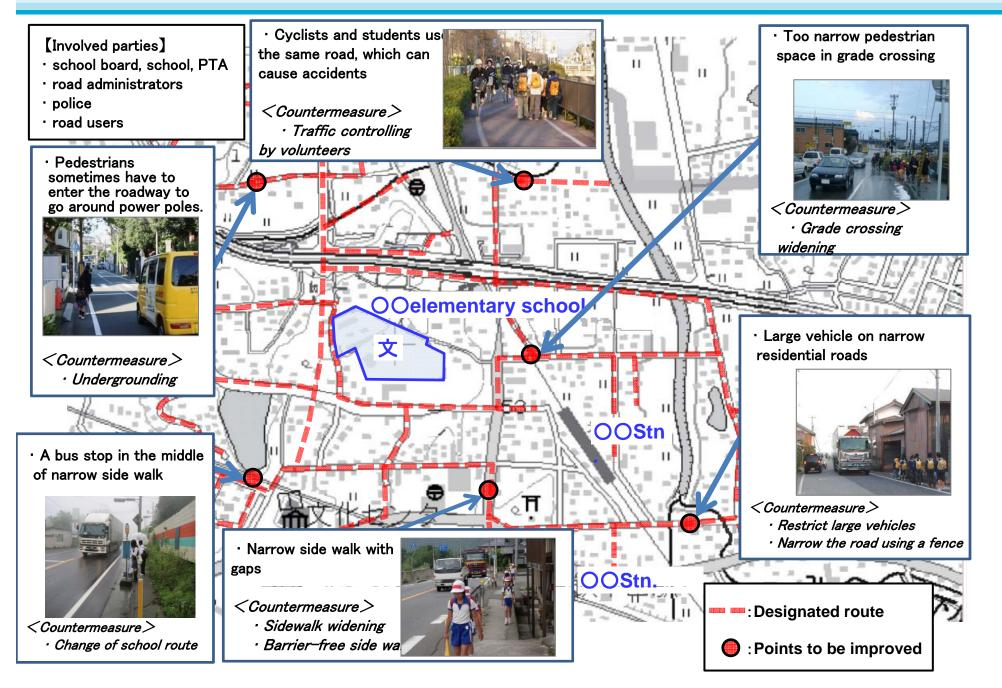
Work Flow of Urgent Joint Inspections for School Road Safety





Cooperative Safety Enhancement Measures for School Roads





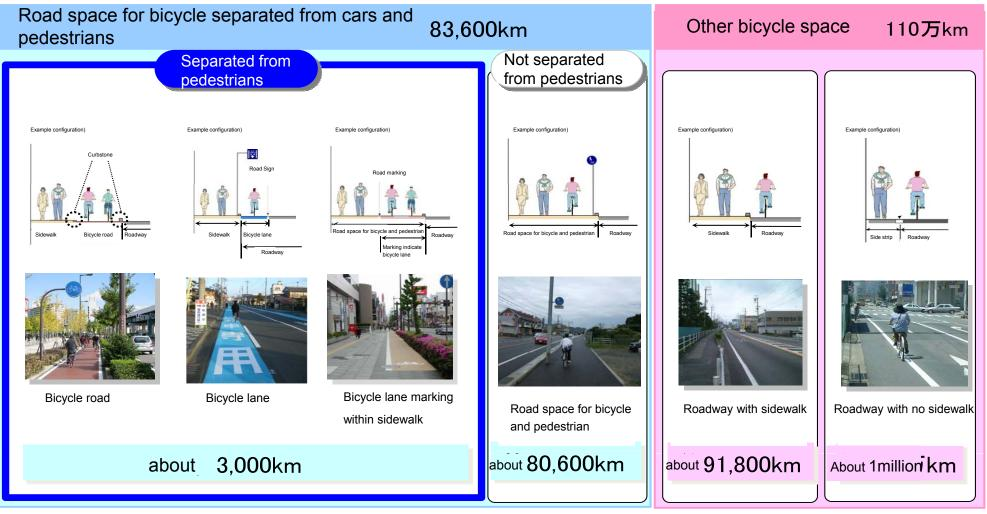


Improvement of Environment for Cyclists



Background of Safe and Comfortable Environment for Cyclists 🖤 Ministry of Land, Infrastructure, Transport ar

• Total length of road space for bicycle separated from cars and pedestrians is only 3,000km.



Entire roads length across the country: 1.2 million km



-Bicycle road

Bicycle-only road space structurally separated from roadway such as curb line.



-Roadway (not separated from roadway)

Road space for bicycles is not separated from cars. As necessary, colored road shoulder, belt-shaped marking or pictogram are used to indicate where cyclists are supposed to be.



Colored road shoulder



Pictogram



Belt-shaped road marking

-Bicycle lane

Bicycle-only lane that is designated through traffic regulation. Bicycle lane is visually separated.



Integrated Improvement for Bicycle Safety Enhancement



Examples of integrated improvement for bicycle safety enhancement

①On-street parking

■Add space for cars in parking or loading/unloading operation beside bicycle road



②Promotion of bicycle use

Creating and distributing bicycle map ■Advertise bicycle-friendly routes, spots that needs extra caution, parking spots for bicycles



[Reference: website of Niigata City]

Install parking meters beside bicycle lane



Development of on-street parking for bicycles



Bicycle Rental

• Provided at public transport facilities and popular tourist spots for easy access to bicycles.



Rental cycle for tourists



["Koto rin" a rental cycle system provided in Nara City]